

## Gloucester Circuit

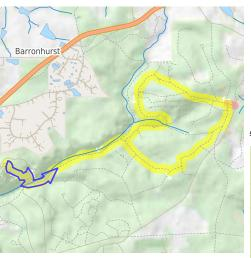




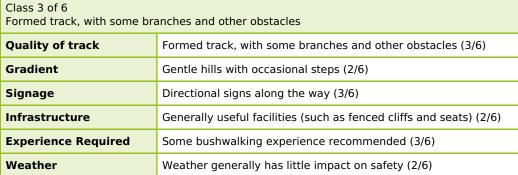


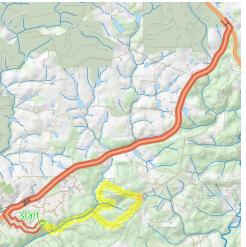


Starting from the car park at the end of Burma Road, Pemberton, this walk takes you on a circuit in Gloucester National Park. You can enjoy a half-day of wandering through young and old karri trees and look for hidden creeks and waterfalls. The birdlife is also diverse in the area and makes it suitable for enthusiasts, hosting parrots, lorikeets and wrens. There are useful facilities around the car park; you can have lunch before or after your walk and visit one of the tallest climbable trees, Gloucester Tree, in the world. Let us begin by acknowledging the Traditional Custodians of the land on which we travel today, and pay our respects to their Elders past and present.









Getting to the start: From South Western Highway, 1, Middlesex.

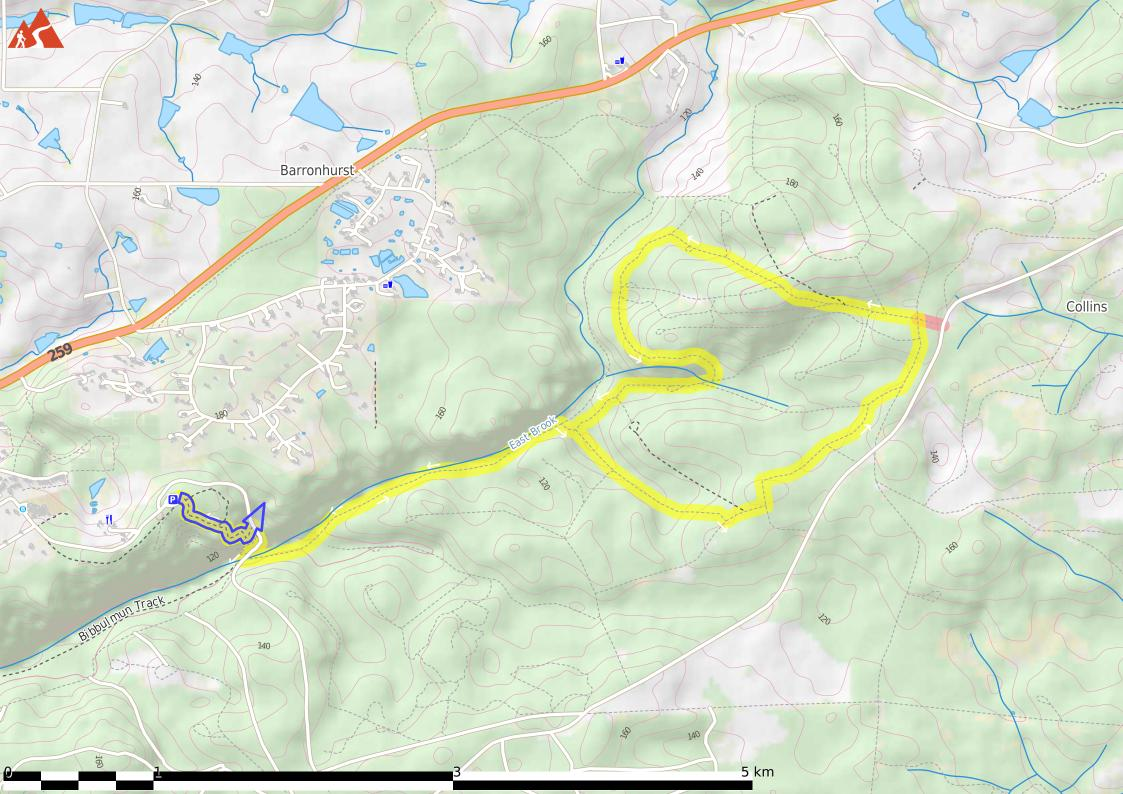
- Turn on to Vasse Highway then drive for 16.1 km
- Turn left onto Robinson Street and drive for another 500 m
- Turn left onto Glew Street and drive for another 180 m
- Turn right onto Widdeson Street and drive for another 270 m
- Turn left onto Kennedy Street and drive for another 1.5 km
- Continue and drive for another 195 m

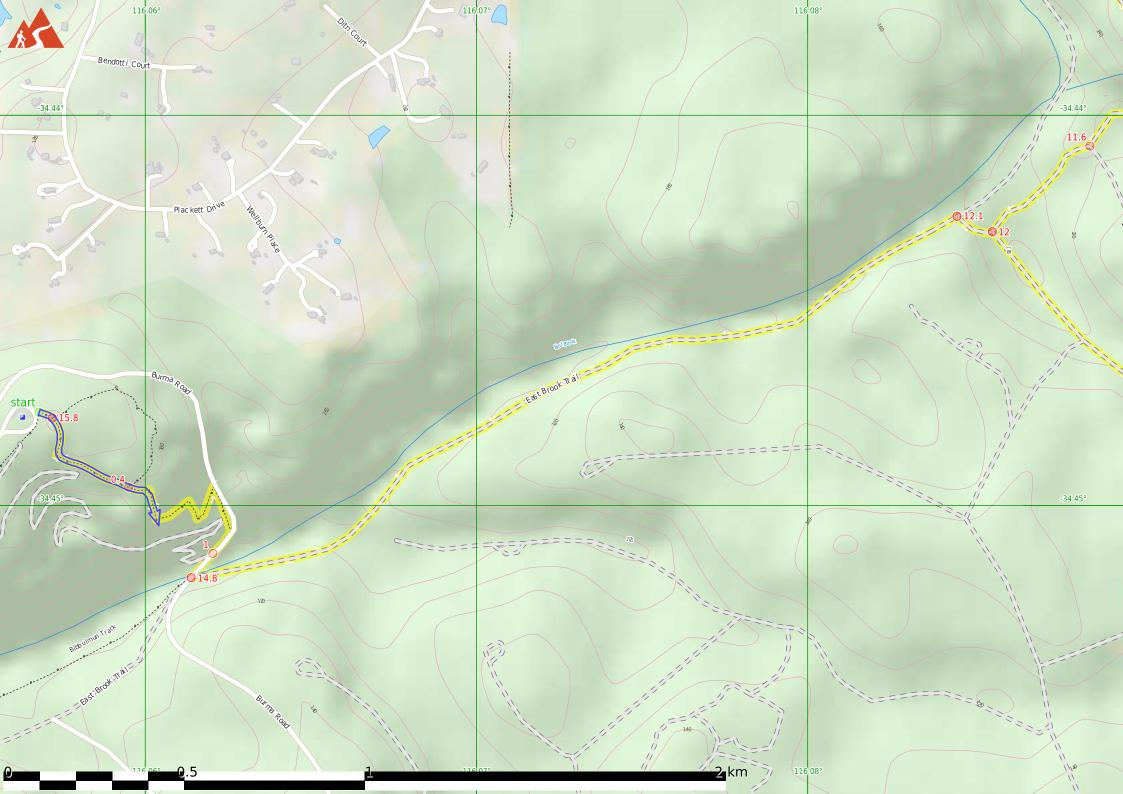
## Before you start any journey ensure you;

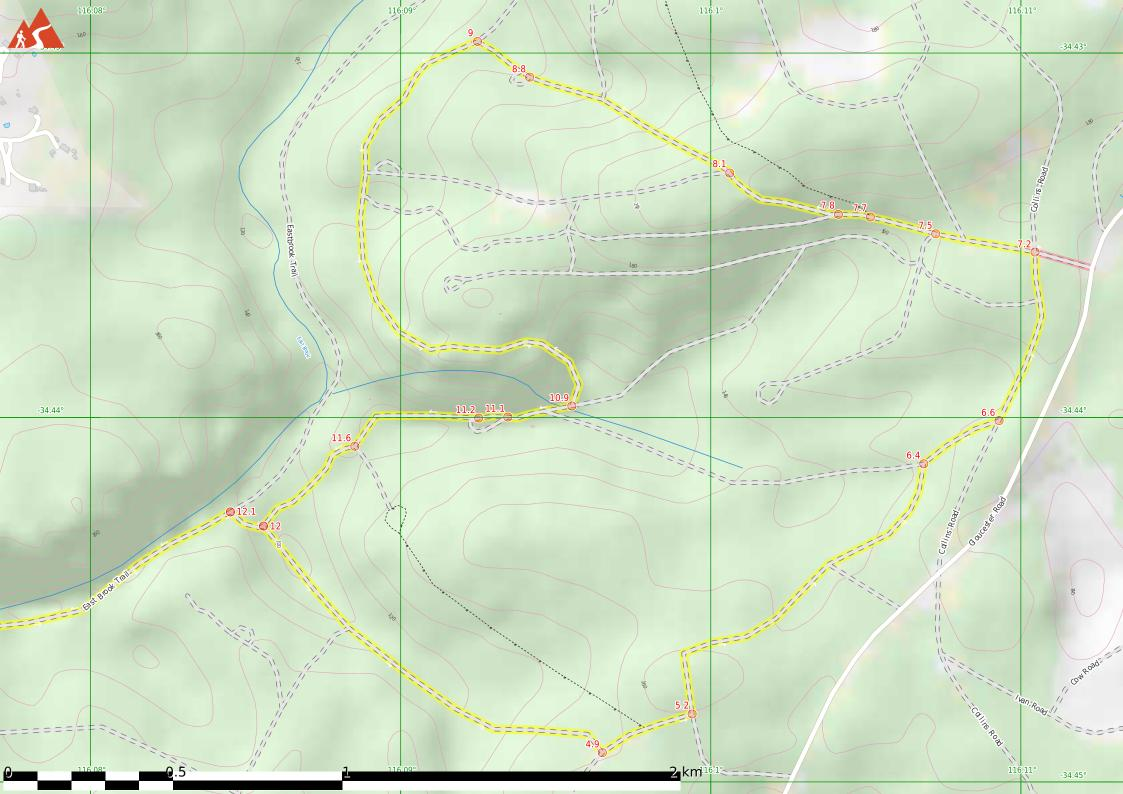
- Tell someone you trust where you are going and what to do if you are late returning
- Have adequate equipment, supplies, skills & knowledge to undertake this journey safely
- Consider weather forecasts, park/track closures & fire dangers
- Can respond to emergencies & call for help at any point
- Are healthy and fit enough for this journey

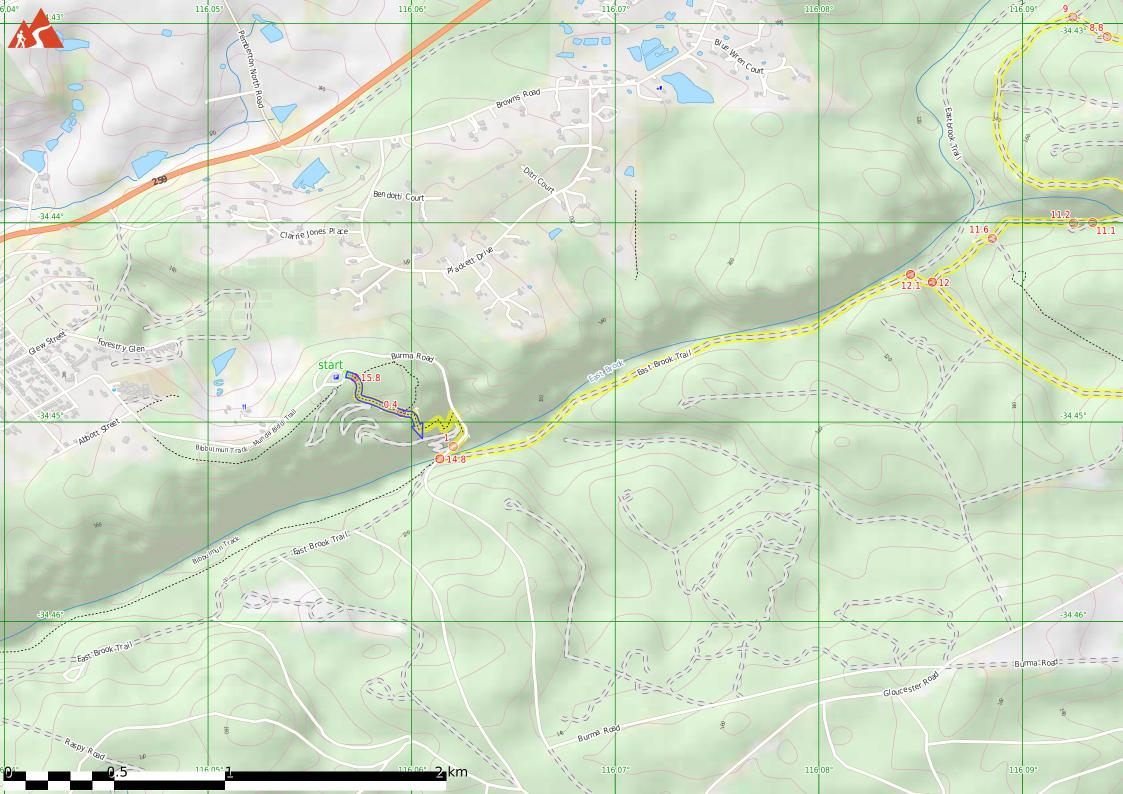
If not, change plans and stay safe. It is okay to delay and ask people for help.

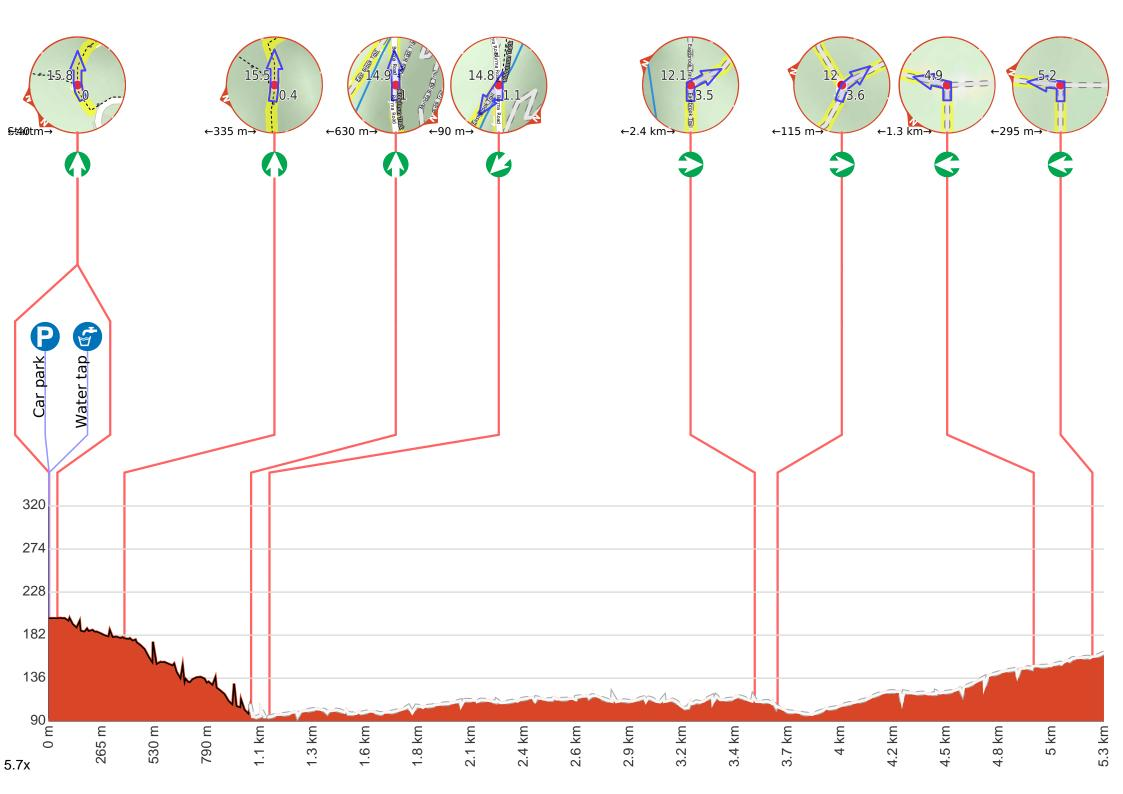


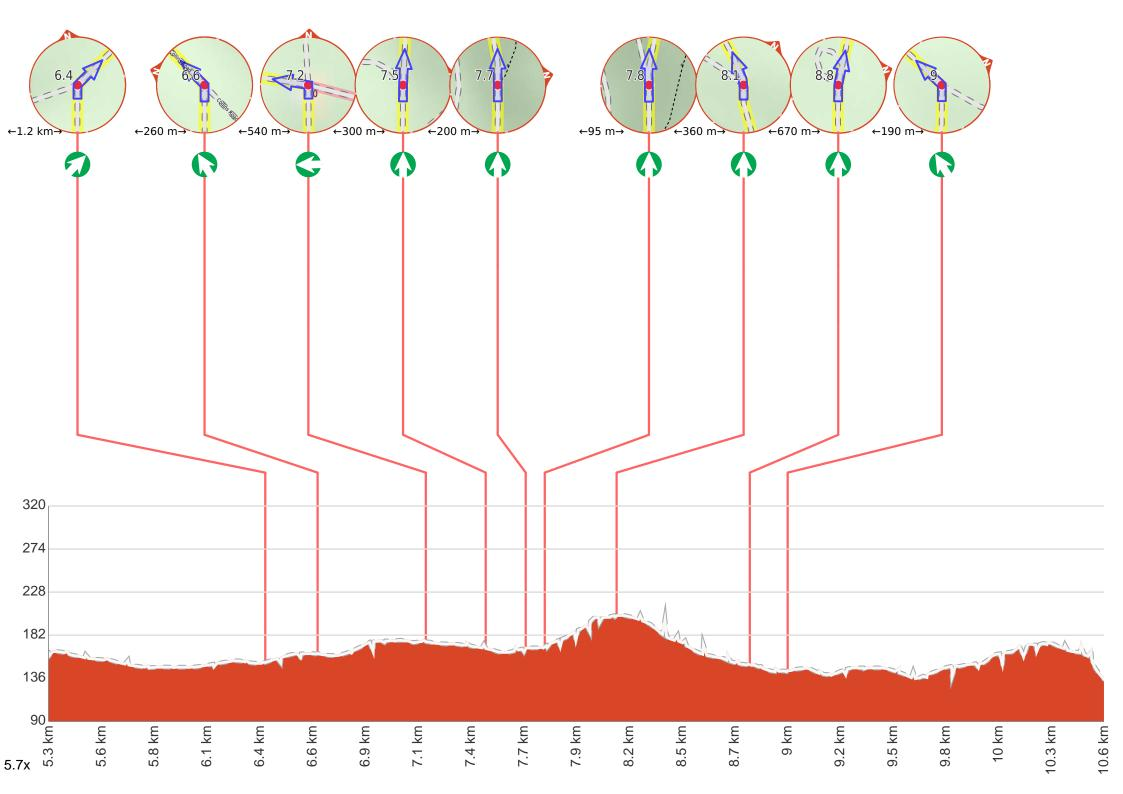


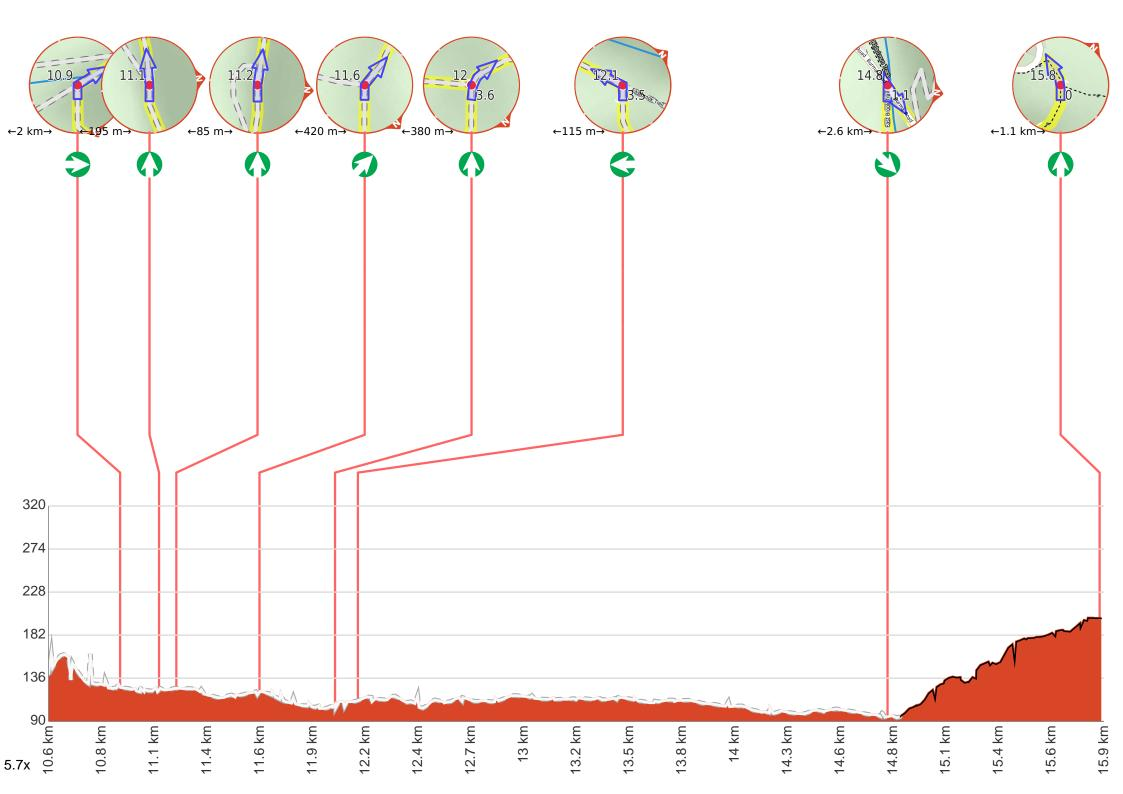












Getting started: From the car park along Burma Road (205 metres southwest of the Gloucester Tree itself), head towards the slanted hip-height signpost along the paved way. Pass by the said signpost (to your left) and keep moving in the direction of the boardwalk ahead. After you view the Gloucester Tree, turn back and head along the boardwalk again. Facing the car park, turn left and start following the dirt track. Pass by a brown "Dukes Walk - Karri Views - Gloucester Route" sign to your right and stay on the same track to continue along Gloucester Circuit (counterclockwise).



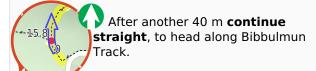
**Start** heading along *Bibbulmun Track*.

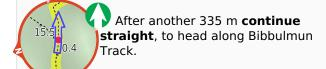


Find the car park at the start.



Find the water tap at the start.

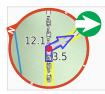




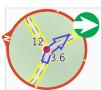
After another 630 m (at the intersection of Burma Road & Munda Biddi Trail) **continue straight**, to head along Burma Road (a vehicle track).



After another 90 m (at the intersection of East Brook Trail & Burma Road) **turn sharp left**, to head along East Brook Trail (a vehicle track).



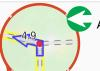
After another 2.4 km **turn right**.



After another 115 m turn right.



After another 400 m **continue straight**.



After another 880 m turn left.



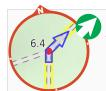
After another 150 m continue straight.



After another 145 m turn left.



After another 710 m  ${\color{red} \textbf{continue straight}}.$ 



After another 450 m veer right.



After another 260 m **veer left**, to head along Collins Road.



After another 390 m **continue straight**, to head along Collins Road.

**Start of an alternate access route**: An alternate access point from/to Gloucester Road (dirt).



Start.



After another 175 m come to the end.



After another 150 m turn left.



After another 210 m  ${f continue}$  straight.



After another 85 m continue straight.



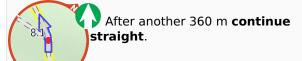
After another 200 m continue straight.







After another 40 m come to the end.







After another 30 m continue straight.



After another 560 m continue straight.

