

5 min to 10 min



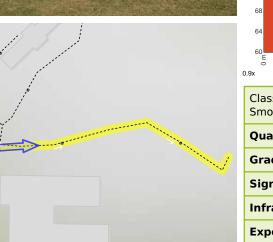


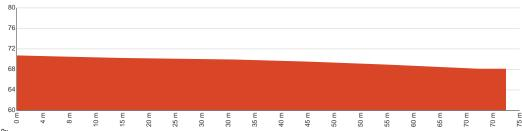






The Georges Heights Lookout has a brilliant view, which is well worth the short stroll from the road. The track is wheelchair-accessible and leads past some interesting signs about the area. The grass surrounding the lookout is also a nice place to lay the picnic rug for lunch. Georges Heights is the site of a series of gun emplacements, and provides great views over the harbour. Let us begin by acknowledging the Borogegal & Cammeraigal people, Traditional Custodians of the land on which we travel today, and pay our respects to their Elders past and present.

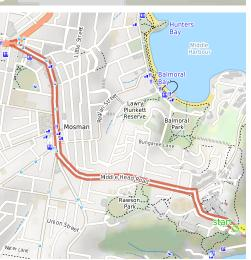




Class 1 of 6 Smooth and hardened path	
Quality of track	Smooth and hardened path (1/6)
Gradient	Flat, no steps (1/6)
Signage	Clearly signposted (1/6)
Infrastructure	Generally useful facilities (such as fenced cliffs and seats) (1/6)
Experience Required	No experience required (1/6)
Weather	Weather generally has little impact on safety (1/6)

Getting to the start: From Military Road, A8

- Turn on to Military Road then drive for 950 m
- At roundabout, take exit 1 onto Middle Head Road and drive for another 1.1 km
- Turn right onto Suakin Drive and drive for another 440 m

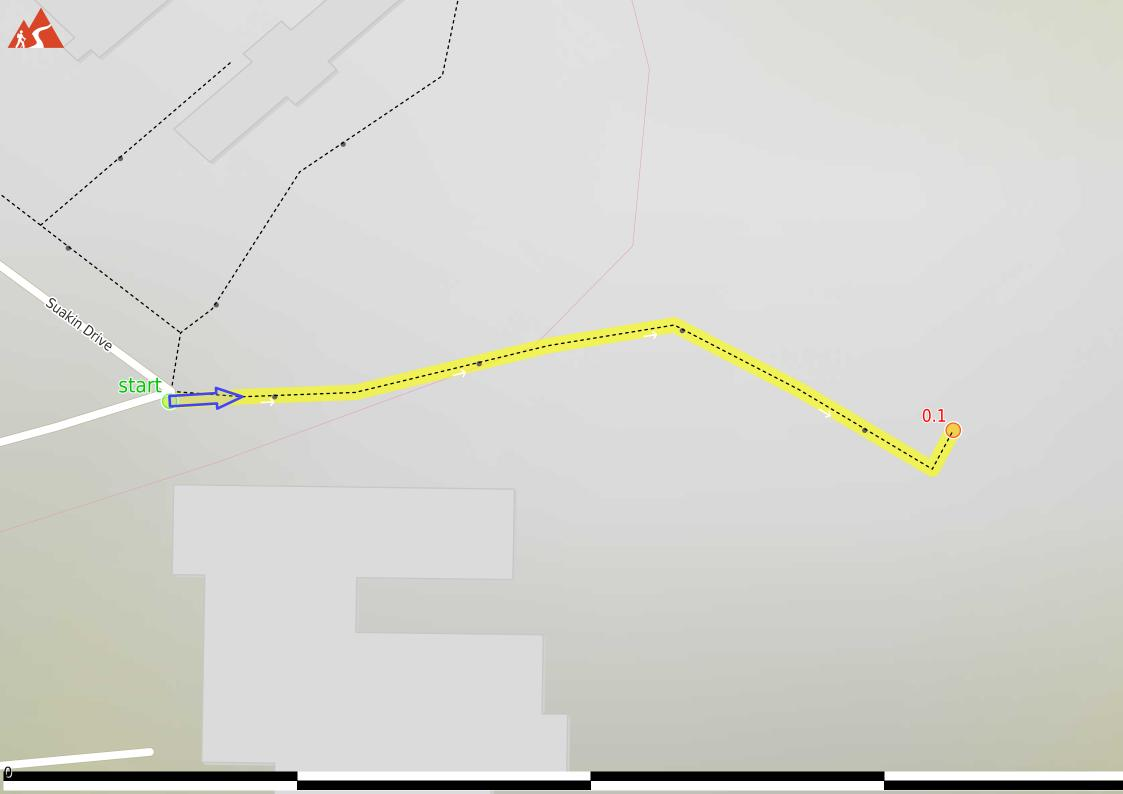


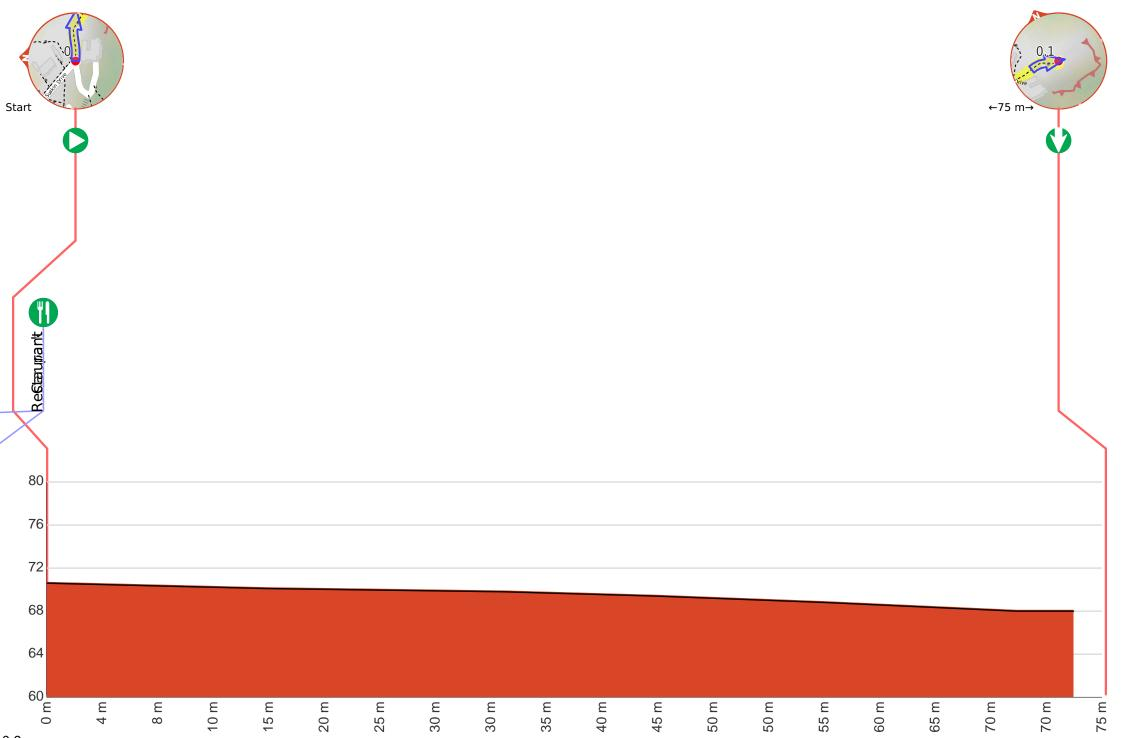
Before you start any journey ensure you;

- Tell someone you trust where you are going and what to do if you are late returning
- · Have adequate equipment, supplies, skills & knowledge to undertake this journey safely
- Consider weather forecasts, park/track closures & fire dangers
- · Can respond to emergencies & call for help at any point
- Are healthy and fit enough for this journey
- If not, change plans and stay safe. It is okay to delay and ask people for help.

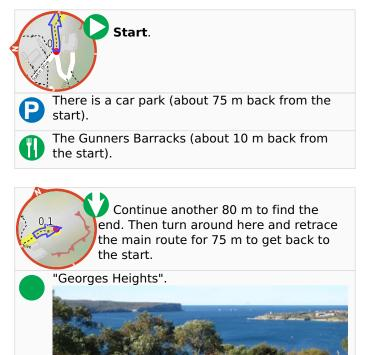


valking is fun but also can be dangerous. All information here is general and your personal and specific situation needs to be considered. You need to be prepared to cope with ds of errors and/or omissions. Neither the authors nor publishers accept responsibility or liability for any inconvenience, loss or injury sustained. hwalk.com. The maps and some text in this document are generated using Open Database Licenced data © OpentifuetMateMathand other sources.





Getting started: From the intersection, this walk follows the sign to Georges Head Lookout, down the hill to the circular paved lookout above the fortifications.



Georges Heights is a gun emplacement with a commanding 180-degree view over the entrance to the harbour. The old gun emplacements are still in position, with their arcs of fire explained in the signs nearby. The view from this lookout is magnificent.